LOS ANGELES COUNTY DEPARTMENT OF PUBLIC WORKS

BENCHMARKS



LA CANADA/PASADENA QUAD

2005 ADJUSTMENT 2005 BASELINE NAVD 88 DATUM FOOT/METER

PREFACE

The Department of Public Works level net is composed of more than 1,700 miles or 2720 kilometers of levels supporting in excess of 9,000 benchmarks. Previously when a major readjustment of the net was undertaken, to emphasize the complete break with previous elevations, the CY, CG, and CL, series benchmarks were re-labeled DY, DG, and DL, respectively. Beginning in 1993 the Baseline readjustment year will be indicated on Baseline BM's, as indicated below (*). Henceforth all BM numbers will be labeled as a Y, G, or L series that will no longer indicate the major adjustment year.

To facilitate the adjustment, indexing and distribution of the adjusted values of the net, the county territory was divided into 33 quads or areas. For the identification purposes each quad was given a name (i.e. "Rosemead"," La Mirada", and "Santa Fe"...etc). When benchmarks and elevations in the quad are used, the name of the bench and quad must be stated in the description, i.e.:

(*) BASELINE 90.057 L&BR IN CTR OF CB RET @ NE COR Y 9191 (1990) 295.461 LA HABRA BLVD & VALLEY HOME AVE

It is expected that this general adjustment will for the most part remain sound for 8 to 10 years. Updating constrained adjustments will continue in the future. When a quad is readjusted, new elevations will be published and the date of readjustment will be noted in the benchmark description. Two benchmarks with different adjustment dates will not normally agree with each other.

The basic accuracy of the net is reflected by an indicated field probable error of \pm 0.017 feet per mile (4mm per kilometer) of leveling as determined from conditions of closure. However, many years of experience in vertical control in the greater Los Angeles basin and Antelope Valley indicates that because of varying degrees of subsidence and heaving, the true datum is recovered only by obtaining substantial agreement of a number of benchmarks.

The users of this network of benchmarks are invited to assist in its maintenance by notifying this department of cases of obliteration, apparent mistakes in descriptions or elevations, and the disturbance of benchmarks.

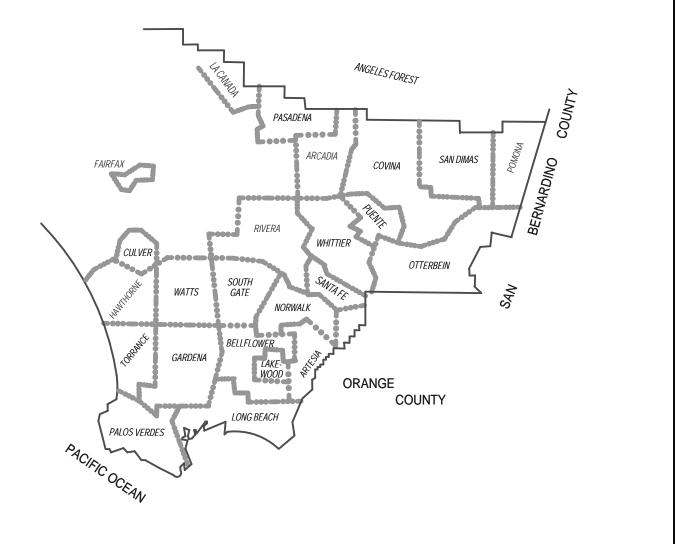
Datum: North American Vertical Datum of 1988 (NAVD88)

Note: NAVD 1988 minus approximately 2.3 feet (70 cm) equals NGVD 1929 Datum. For more accurate equations at individual benchmarks refer to previous publications.

Abbreviations used in Benchmark Descriptions

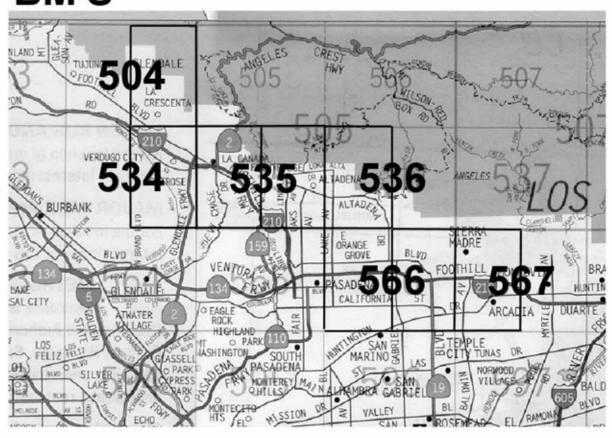
Abbreviations	Descriptions	Abbreviations	Descriptions
ABUT	Abutment	LT	Lead and Tack
ALG	Along	LACE	Los Angeles City Engineer
ANG PT	Angle Point	LACS	La County Engineer
B/W	Back of Walk	LAFC	La County Flood Control
BCR	Begin Curb Return	L&BN	Lead and Bench Nail
BC	Begin Curve	L&BR	Lead and Brad
BLDG	Building	L&N	Lead and Nail
BM	Benchmark	L&SPK	Lead and Spike
BT SPK	Boat or Bolt Spike	L&T	Lead and Tack
BR CAP	Brass Cap Monument	MCR	Middle Curb Return
C B	Catch Basin	MKD	Marked
CTR	Center	MC	Middle Curve
C/L	Centerline	MON	Monument
C/L INT	Centerline Intersection	N/O	North of
C/L PROD	Centerline Produced	NR	Near
CONC	Concrete	OPP	Opposite
COR	Corner	PI	Point of Intersection
COE	Corps of Engineers	PK&W	PK Nail and Washer
CULV	Culvert	P/L	Property Line
CYN	Canyon	POST	Point on Simi-Tangent
СВ	Curb	PP	Power Pole
CS MON	Co. Eng. Monument	PVMT	Pavement
CT SPK	Cut Spike	PROD	Produced
DPW	Dept of Public Works	RD	Road
DR	Driveway	RDBM	Road Dept Benchmark
E/O	East of	RDBM TAG	Road Dept Benchmark Tag
ECR	End Curb Return	RR	Railroad
EC	End Curve	R/W	Right of Way
ENT	Entrance	SDMH	Storm Drain Manhole
FL	Flow line	SMH	Sewer Manhole
FTG	Footing	SPK	Spike
FRWY	Freeway	ST&W	Spike Tin and Washer
F/W	Front of Walk	S/O	South of
GAR	Garage	TP	Telephone Pole
HDWL	Head Wall	USC&GS	US Coast and Geodetic
_			Survey
HSE	House	USGS	US Geological Survey
HWY	Highway	WK	Walk
INT	Intersection	W/O	West of
IP	Iron Pipe		

COUNTY KERN COUNTY LANCASTER LANCASTER LANC WEST LANCASTER LANC PALMDALE LLANO VENTURA COUNTY MALIBU PACIFIC OCEAN



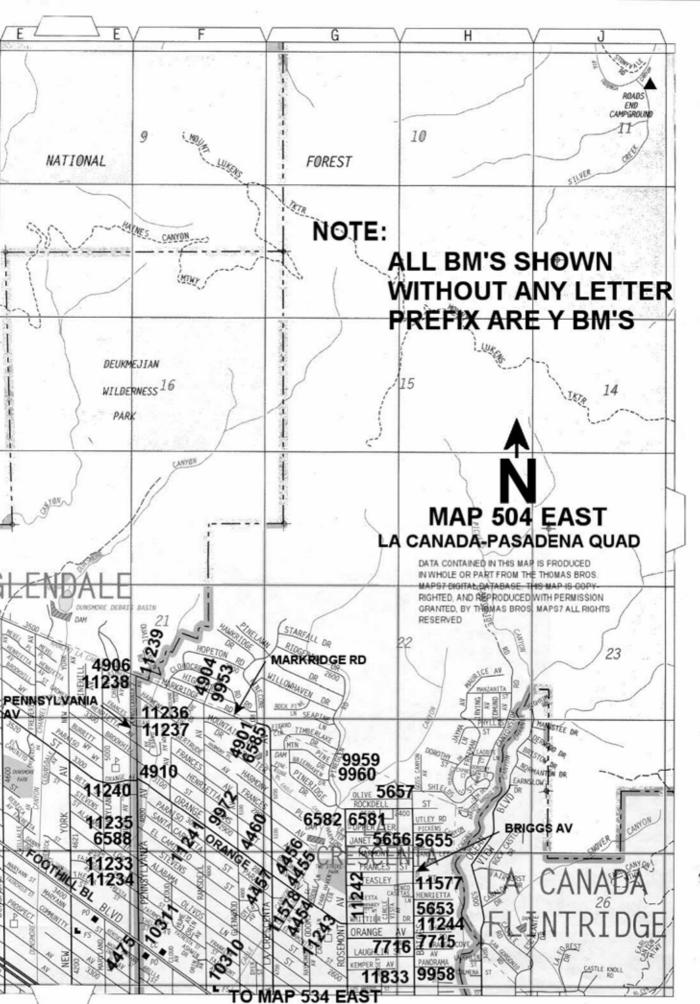
LA CANADA / PASADENA QUAD INDEX

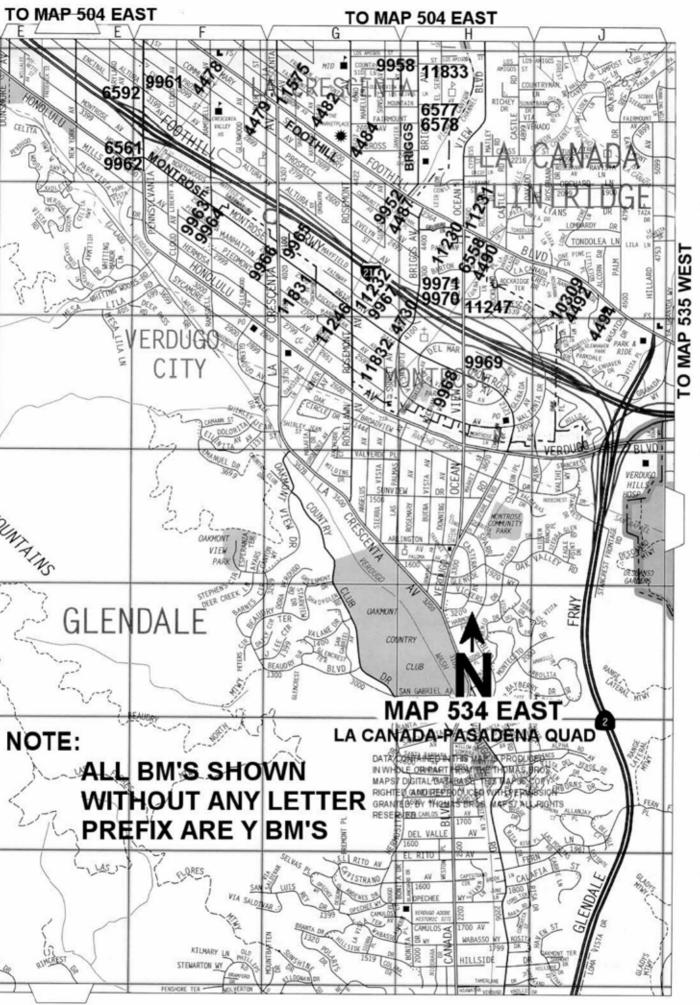
ALL BM'S SHOWN WITHOUT ANY LETTER PREFIX ARE "Y" BM'S

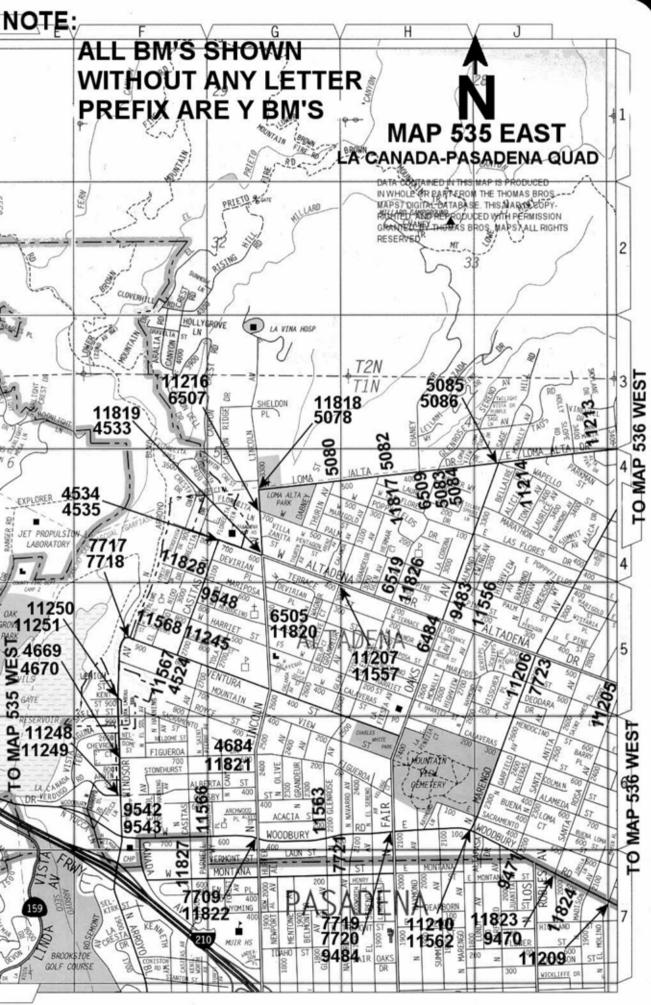


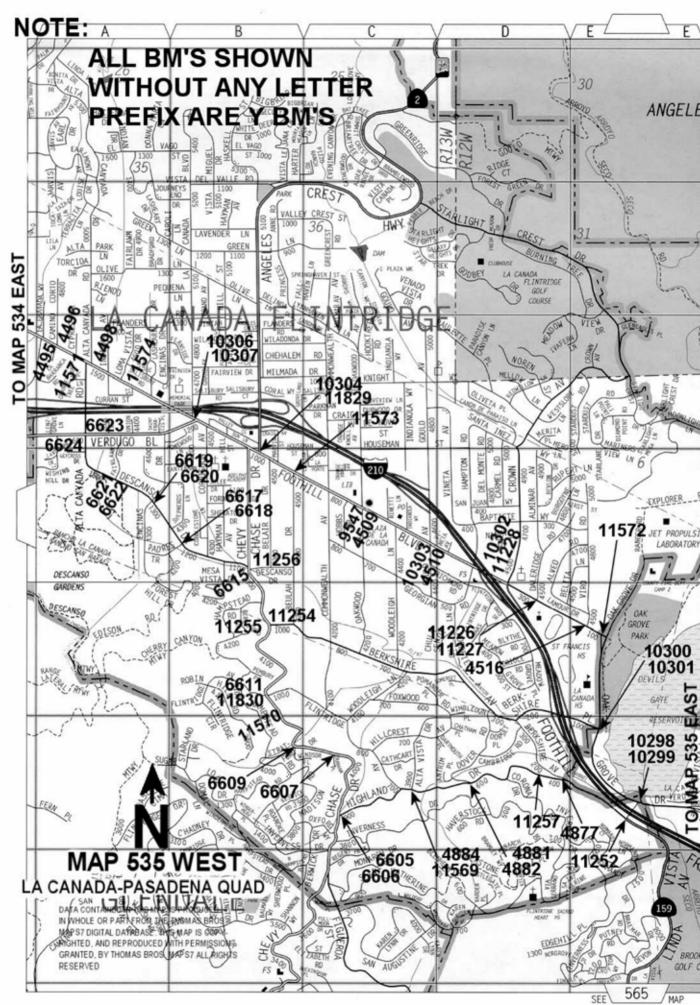
NUMBERS REFER TO THOMAS BROS PAGE NUMBERS

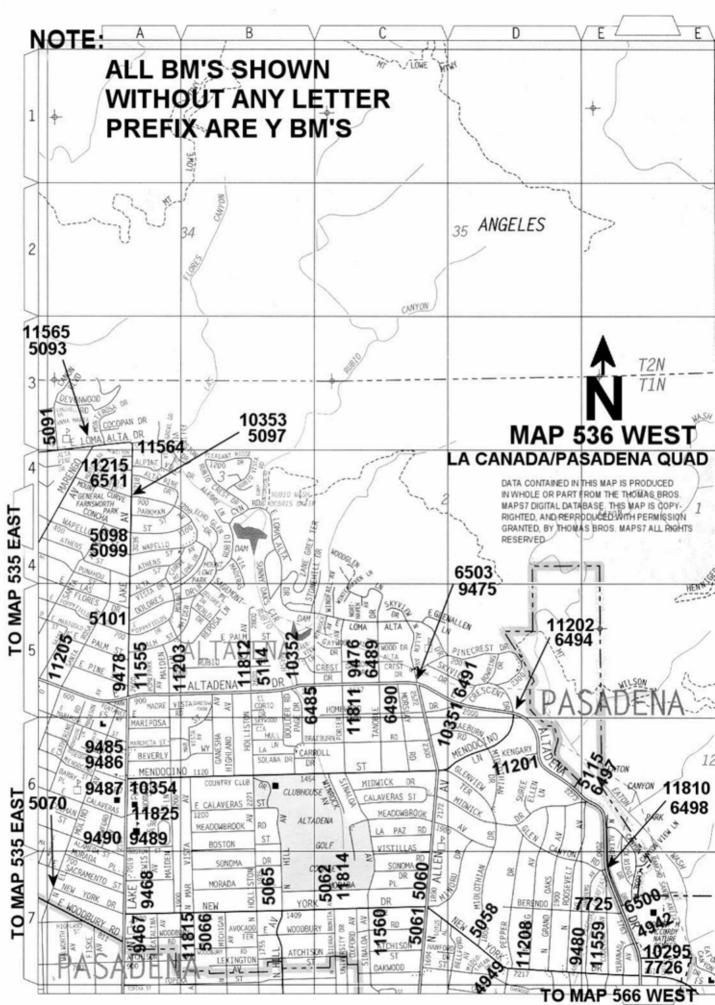
EACH THOMAS BROS
PAGE IS DIVIDED INTO
TWO INDEX PAGES
EAST AND WEST

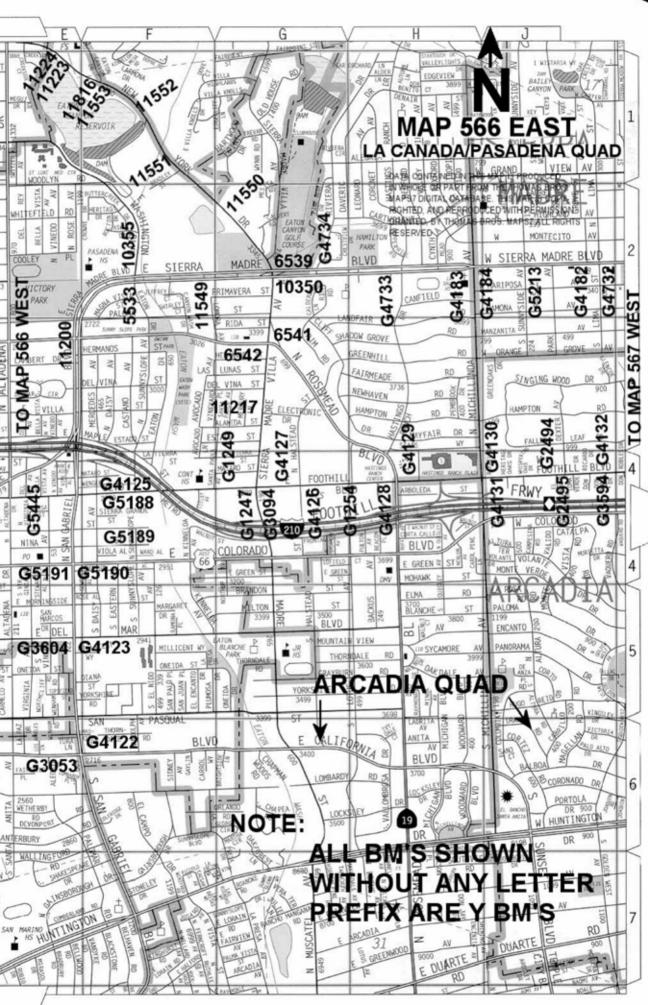
















QUAD YEAR	ELEV FOOT/M		3M N	UMBER
BASELINE (2005)		L&BN IN E CB 9M(29.5FT) N/O BCR @ NE COR FOOTHILL BLVD & SIERRA MADRE VILLA	G	1247
BASELINE (2005)		RAMSET IN S CB 300MM(1FT) W/O BCR @ SE COR SANTA PAULA AVE & FOOTHILL BLVD	G	1249
BASELINE (2005)		L&BN IN S CB FOOTHILL BLVD 10.5M(34FT) S/O C/L IN CTR OF C. B. @ BLDG #3600 161M(530FT) W/O ROSEMEAD BLVD	G	1254
BASELINE (2005)		SPK&W IN N CB 300MM(1FT) E/O BCR @ NE COR FOOTHILL BLVD & DEXTER AVE MKD BM	G	2494
BASELINE (2005)	204.934 F	L&BN IN E CB 300MM(1FT) S/O BCR @ NE COR DEXTER AVE & FOOTHILL BLVD (N SERV RD) 7.5M(24.6FT) N/O & 6.5M(21.3FT) E/O C/L INT	G	2495
BASELINE (2005)		SPK IN E CB 2M(6.5FT) S/O BCR @ SE COR CALIFORNIA BLVD & SAN GABRIEL BLVD	G	3053
BASELINE (2005)		CS MON IN WELL 300MM(1FT) E/O CF 15M(49FT) N/O BCR @ NE COR FOOTHILL BLVD & SIERRA MADRE VILLA MKD (BM 10-9A RE 5869 1962)	G	3094
BASELINE (2005)		RDBM TAG IN N CB FOOTHILL BLVD 300MM(1FT) E/O BCR SERVICE RE 8M(26FT) N/O C/L & 23M(75.5FT) E/O C/L DON ROBLES DR	G	3594
BASELINE (2005)		L&BN IN S END C. B. 1M(3.3FT0 N/O BCR @ NW COR DEL MAR BLVD & SAN GABRIEL BLVD	G	3604
PASADENA (2005)		PK&TAG IN E CB 1M(3.3FT) E/O BCR @ NE COR BALDWIN AVE & HAMPTON RD MKD (BM)	G	4016
PASADENA (2005)		RDBM TAG IN E CB (SERV RD) @ S END C. B. 13.5M(44FT) W/O & 9M(29.5FT) N/O C/L INT BALDWIN AVE & HAMPTON RD	G	4017
PASADENA (2005)		RDBM TAG IN S CB 7M(23FT) E/O BCR @ SE COR BALDWIN AVE & ORANGE GROVE AVE	G	4018
PASADENA (2005)		RDBM TAG IN W CB @ S END C. B. 300MM(1FT) N/O BCR @ NW COR BALDWIN AVE & ORANGE GROVE AVE	G	4019
PASADENA (2005)		RDBM TAG IN E CB BALDWIN AVE 8M(26FT) E/O C/L & $2.5M(8.2FT)$ S/O C/L PROD BONITA AVE (FR THE W)	G	4020
PASADENA (2005)		RDBM TAG IN N CB 600MM(2FT) W/O BCR @ NW COR BALDWIN AVE $\&$ BONITA AVE (FR THE W)	G	4021
PASADENA (2005)		RDBM TAG IN W CB @ C. B. 15.5M(51FT) N/O BCR @ NW COR SIERRA MADRE BLVD & MT TRAIL AVE	G	4024
PASADENA (2005)		RDBM TAG IN E CB 14M(46FT) S/O BCR @ SE COR SIERRA MADRE BLVD & MT TRAIL AVE	G	4025
PASADENA (2005)		RDBM TAG IN E CB NR C. B. 8M(26.2FT) N/O BCR @ NE COR SIERRA MADRE BLVD & CANON AVE	G	4027
PASADENA (2005)		RDBM TAG IN W CB 2.5M(8.2FT) N/O BCR @ NW COR SIERRA MADRE BLVD & CLARIDGE ST	G	4028

QUAD YEAR	ELEV FOOT/N		BM N	UMBER
PASADENA (2005)		RDBM TAG IN E CB 600MM(2FT) S/O BCR @ NE COR SIERRA MADRE BLVD & CLARIDGE ST	G	4029
BASELINE (2005)		RDBM TAG IN S END C. B. 2M(6.5FT) N/O BCR @ NE COR SAN GABRIEI BLVD & CALIFORNIA BLVD	. G	4122
BASELINE (2005)		CSBM MON IN N END C. B. @ NE COR SAN GABRIEL BLVD & DEL MAR BLVD MKD (BM 10-7A 1971 RE 5869)	G	4123
BASELINE (2005)		CSBM MON IN N END C. B. 4.5M(14.8FT) N/O BCR @ NW COR FOOTHILL BLVD & DAISY AVE MKD (BM 10-8B 1971 RE 5869)	G	4125
BASELINE (2005)		RDBM TAG IN N CB 300MM(1FT) E/O BCR @ NE COR FOOTHILL BLVD 8 HALSTEAD ST	k G	4127
BASELINE (2005)		RDBM TAG IN S CB 2M(6.5FT) E/O BCR @ SW COR ROSEMEAD BL & FOOTHILL BLVD	G	4128
BASELINE (2005)		CSBM MON 300MM(1FT) N/O CF 1M(3.3FT) E/O BCR @ NE COR ROSEMEAD BL & FOOTHILL BL MKD (BM 10-9C 1971 RE 5869)	G	4129
BASELINE (2005)		CSBM MON IN N END C. B. 3.5M(11.5FT) N/O BCR @ NW COR FOOTHILL BLVD & MICHILLINDA AVE MKD (BM 10-10A 1971)	G	4130
BASELINE (2005)		RDBM TAG IN S CB 300MM(1FT) E/O BCR @ SE COR FOOTHILL BLVD 8 MICHILLINDA AVE	G	4131
BASELINE (2005)		CSBM MON IN W END C. B. 2M(6.5FT) E/O BCR (SERV RD) @ NE COR FOOTHILL BLVD & DON ROBLES DR MKD (BM 10-11A 1971 RE 5869)	G	4132
BASELINE (2005)	168.346	FC BM DISC IN W WINGWALL OF FC CHANNEL 11.5M(37.7FT) N/O C/L FOOTHILL BLVD & 116M(380FT) E/O C/L RANCHO RD MKD (BM 062-31125 1967)	G	4133
PASADENA (2005)		RDBM TAG IN S CB 300MM(1FT) W/O BCR @ SW COR LIMA ST & SIERRA MADRA BLVD	G	4182
PASADENA (2005)		CSBM MON IN S END C. B. 5.5M(18FT) N/O BCR @ NE COR SIERRA MADRE BLVD & MICHILLINDA AVE MKD (BM 25-3B 1975)	G	4183
PASADENA (2005)		RAMSET IN N CB 300MM(1FT) W/O BCR @ NW COR MICHILLINDA AVE & SIERRA MADRE BLVD	G	4184
PASADENA (2005)		L&BR IN CTR CB RET @ SW COR SANTA ANITA AVE & ORANGE GROVE AVE	G	4187
PASADENA (2005)		FC TAG IN CTR CB RET @ NE COR SANTA ANITA AVE & SIERRA MADRE BLVD	G	4188
PASADENA (2005)		RDBM TAG IN S CB 300MM(1FT) E/O BCR @ SE COR FOOTHILL BLVD 8 ALTADENA DR	G	4190
PASADENA (2005)		RDBM TAG IN E CB 300MM(1FT) S/O BCR @ SE COR VILLA ST & ALTADENA DR	G	4193
BASELINE (2005)		RDBM TAG IN SE COR EDISON BOX 600MM(2FT) W/O CF 2M(6.5FT) N/O BCR @ NW COR FOOTHILL BLVD & BALDWIN AVE) G	4545

QUAD YEAR	ELE FOOT	DESCRIPTION B	M N	UMBER
BASELINE (2005)		DPW BM TAG IN S END C. B. $6\mathrm{M}(20\mathrm{FT})$ N/O BCR @ NE COR FOOTHILL BLVD & SANTA ANITA AVE	G	4574
PASADENA (2005)		CITY ENGR TAG RCE #11257 IN N CB 4.5M(14.8FT) W/O BCR @ NW COR ALTADENA DR & VILLA ST	G	4655
PASADENA (2005)		DPW BM TAG IN W CB 300MM(1FT) N/O BCR @ NW COR SIERRA MADRE BLVD & BALDWIN AVE	G	4731
PASADENA (2005)		DPW BM TAG IN N CB 300MM(1FT) W/O BCR @ NW COR SIERRA MADRE BLVD & LIMA ST	G	4732
PASADENA (2005)		DPW BM TAG IN W CB 1.5M(5FT) N/O BCR @ NW COR SIERRA MADRE BLVD & HASTINGS RANCH DR	G	4733
PASADENA (2005)		DPW BM TAG IN W CB 1M(3.3FT) N/O BCR @ NW COR SIERRA MADRE BLVD (N BBL) & RIVERA DR	G	4734
PASADENA (2005)		COE BR MON IN E CB SANTA ANITA AVE 12M(39.4FT) N/O C/L PROD ORANGE GROVE AVE MKD (BM SW-100 1962)	G	5182
PASADENA (2005)		L&BR IN N CB 1M(3.3FT) W/O BCR @ NW COR WOODLAND LN & SANTA ANITA AVE	G	5183
BASELINE (2005)	547.090 166.754	L&BR IN N CB @ BCR @ NW COR SANTA ANITA AVE & FOOTHILL BLVD	G	5184
BASELINE (2005)		L&BR IN S CB @ W END C. B. 2M(6.5FT) W/O BCR @ SW COR RANCHO RD & FOOTHILL BLVD	G	5185
BASELINE (2005)		L&BN IN N CB FOOTHILL BLVD 10M(33FT) N/O C/L & 32M(105FT) E/O C/L PROD BALDWIN AVE (FROM THE S)	G	5186
BASELINE (2005)		DPW BM TAG IN S CB (SERV RD) 2M(6.5FT) E/O BCR @ NE COR FOOTHILL BLVD & BALDWIN AVE S	G	5187
BASELINE (2005)		RAMSET IN N CB 300MM(1FT) W/O BCR @ NE COR DAISY AVE & FOOTHILL BLVD	G	5188
BASELINE (2005)		CITY OF PASADENA L&TAG IN SW CB RET 1.5M(5FT) N/O BCR @ SW COR WALNUT ST & DAISY AVE	G	5189
BASELINE (2005)		DPW BM TAG IN S CB 2M(6.5FT) W/O BCR @ SW COR COLORADO BLVD & SAN GABRIEL BLVD	G	5190
BASELINE (2005)		DPW BM TAG IN E CB 1M(3.3FT) S/O BCR @ SE COR COLORADO BLVD & SAN GABRIEL BLVD	G	5191
PASADENA (2005)		DPW BM TAG IN S CB 1M(3.3FT) E/O BCR @ SE COR SIERRA MADRE BLVD & BALDWIN AVE	G	5212
PASADENA (2005)		L&BR IN E CB 3M(10FT) S/O BCR @ SE COR SUNNYSIDE AVE & SIERRA MADRE BLVD	G	5213
PASADENA (2005)		DPW BM TAG IN N CB 1M(3.3FT) E/O BCR @ NE COR ALTADENA DR & FOOTHILL BLVD	G	5214
PASADENA (2005)		LACO BM TAG IN E CB 1M(3.3FT) N/O BCR @ NE COR SIERRA MADRE BLVD & AUBURN AVE	G	5442

QUAD YEAR	ELE FOOT <i>i</i>	V DESCRIPTION E METER	BM N	UMBER
PASADENA (2005)		LACO FC MON IN S CB 300MM(1FT) W/O BCR @ SW COR SIERRA MADRE BLVD & RANCHO RD	G	5443
PASADENA (2005)		L&T IN W CB 300MM(1FT) N/O BCR @ NW COR SIERRA MADRE BLVD & ORANGEWOOD LN	G	5444
PASADENA (2005)		SPK IN S CB FOOTHILL BLVD 2M(6.5FT) W/O C/L PROD BELLA VISTA ST	G	5445
BASELINE (2005)		L&DPW BM TAG IN N CB FOOTHILL BL 12.2M(40FT) E/O C/L PROD BURNELL OAKS LN	G	5525
BASELINE (2005)		LA CO DPW TAG @ MCR @ SE COR SIERRA MADRE BL & SANTA ANITA AV	G	5532
LA CANADA (2005)		L&T IN W CB RET ORANGE AVE 300MM(1FT) S/O BCR @ NW COR EL ADOBE LN MKD (BM)	Y	4454
LA CANADA (2005)		L&T IN N CB ORANGE AVE $300 \text{MM} (1 \text{FT}) \text{ W/O C}$. B. $6 \text{M} (20 \text{FT}) \text{ N/O C/L } \& 6.5 \text{M} (21.3 \text{FT}) \text{ W/O FC CHANNEL } 122 \text{M} (400 \text{FT}) \text{ E/O C/L LA CRESCENTA AVE}$	Υ	4455
LA CANADA (2005)		L&T IN S CB ORANGE AVE 300MM(1FT) W/O C. B. 6M(20FT) S/O C/L & 4.5M(14.8FT) W/O FC CHANNEL 122M(400FT) E/O C/L LA CRESCENTA AVE	Y	4456
LA CANADA (2005)	1,781.888 543.121	L&T NR CTR CB RET @ SE COR LA CRESCENTA AVE & ORANGE AVE	Y	4457
LA CANADA (2005)		L&T NR CTR CB RET @ SW COR ORANGE AVE & GLENWOOD AVE MKD (BM)	Υ	4460
LA CANADA (2005)		L&BR IN N CB 9M(29.5FT) E/O BCR @ NE COR PENNSYLVANIA AVE & FOOTHILL BLVD	Υ	4475
LA CANADA (2005)		WIRE SPK NR C/L CONC HDWL DRAINAGE CHANNEL 1.5M(5FT) N/O CF FOOTHILL BLVD 14M(46FT) N/O C/L & $123M(400FT)$ E/O C/L RAMSDELL AVE (W/O BLDG #2933)	Y	4478
LA CANADA (2005)		CUT SPK IN W CB @ BCR @ NW COR FOOTHILL BLVD & LA CRESCENTA AVE (IN C. B.)	Y	4479
LA CANADA (2005)		L&BR IN N CB 4.5M(14.8FT) E/O BCR @ NE COR FOOTHILL BLVD & RAYMOND AVE	Y	4482
LA CANADA (2005)		L&BN IN N CB 9M(29.5FT) E/O BCR @ NE COR FOOTHILL BLVD & ROSEMONT AVE	Υ	4484
LA CANADA (2005)		RAM SET IN W END HDWL 600MM(2FT) E/O BCR 4.5M(14.8FT) N/O N CF @ NE COR FOOTHILL BL & BRIGGS AVE	Υ	4487
LA CANADA (2005)		ST CAL BR CAP IN N CB 300MM(1FT) W/O BCR @ NE COR FOOTHILL BLVD & CASTLE RD	Y	4490
LA CANADA (2005)		CS BM MON 300MM(1FT) E/O CF 1.5M(5FT) S/O BCR @ NE COR FOOTHILL BL & LITTLETON PL MKD (BM 47-10 1955 RE 63)	Υ	4492

QUAD YEAR	ELEV FOOT/METER	DESCRIPTION	вм м	IUMBER
LA CANADA (2005)	1,498.659 L&BN IN S CB FOOT 456.793 C/L PROD PALM DR	HILL BLVD 12M(39FT) S/O C/L & 4.5M(14.8FT) E/O	Y	4494
LA CANADA (2005)	1,457.139 L&BN IN S CB 1.5M(5 444.137 CAMINO CORTO	5FT) E/O BCR @ SW COR FOOTHILL BL & EL	Υ	4495
LA CANADA (2005)	1,457.184 L&BN IN S CB 600MN 444.151 CAMINO CORTO	M(2FT) E/O BCR @ SE COR FOOTHILL BL & EL	Υ	4496
LA CANADA (2005)	1,450.425 RAMSET IN E CB 600 442.091 ALTA CANYADA RD	DMM(2FT) N/O BCR @ NE COR FOOTHILL BLVD &	Y	4498
LA CANADA (2005)		0MM(1FT) S/O CF 10M(32.8FT) E/O BCR @ SE COF 0AKWOOD AVE MKD (BM 47-6 1955)	₹ Y	4509
LA CANADA (2005)	1,195.017 RAM SET IN S CB 1N 364.242 GOULD AVE	M(3.3FT) W/O BCR @ SW COR FOOTHILL BLVD &	Υ	4510
LA CANADA (2005)		C WALK 300MM(1FT) S/O SLY CF 7M(23FT) S/O C/L 8M(125FT) E/O C/L PROD VIRO RD MKD (BM 47-4	Y	4516
LA CANADA (2005)	1,173.031 L&SPK IN S CB VENT 357.541 PROD CASITAS AVE	TURA ST 4.5M(14.8FT) S/O C/L & 3M(9.8FT) W/O C/ MKD (AE 505)	L Y	4524
LA CANADA (2005)	1,259.193 RD HD SPK IN S CB (383.803 ALTADENA DR	600MM(2FT) E/O BCR @ SE COR LINCOLN AVE &	Y	4533
LA CANADA (2005)	1,241.802 RD HD SPK IN S CB 378.502 ALTADENA DR	2M(6.5FT) E/O OF END @ SE COR CASITAS AVE &	Υ	4534
LA CANADA (2005)	1,242.518 L&T IN N CB ALTADE 378.721 CASITAS AVE	ENA DR 8M(26FT) N/O C/L & 18.5M(60.7FT) E/O C/L	Y	4535
LA CANADA (2005)	1,117.872 L&T IN E CB WINDS0 340.728 14.6M(48FT) N/O C/L	OR AVE 600MM(2FT) S/O C. B. 4.5M(15FT) E/O C/L FIGUEROA DR	& Y	4669
LA CANADA (2005)	1,116.489 RD HD SPK IN W CB 340.307 N/O C/L PROD FIGUR	WINDSOR AVE 8.5M(28FT) W/O C/L & 1.5M(5FT) EROA DR MKD (AE 248)	Υ	4670
BASELINE (2005)	1,138.068 BT SPK IN E CB 600M 346.884 FIGUEROA DR	MM(2FT) E/O BCR @ NE COR LINCOLN AVE &	Υ	4684
LA CANADA (2005)	1,326.062 CRESCENTA WATER 404.185 COR MONTROSE AV	R CO MON IN CB RET 5M(16.4FT) S/O BCR @ NW VE & BRIGGS AVE	Y	4730
LA CANADA (2005)	1,126.084 RDBM TAG IN SE CC 343.231 HIGHLAND DR NR IN	DR OF CONC VALVE BOX 15M(49FT) N/O C/L NT BERKSHIRE AVE	Υ	4877
LA CANADA (2005)	·	B DOVER RD 5M(16.4FT) N/O C/L & 7.5M(24.6FT) ID DR (1.5M(5FT) W/O END CB)	Υ	4881
LA CANADA (2005)		ER RD 3.5M(11.5FT) S/O C/L & 30M(98FT) W/O AND DR (16.4FT W/O END CB)	Y	4882
LA CANADA (2005)	1,272.526 L&T IN W CB 300MM 387.867 VISTA DR	(1FT) N/O BCR @ NW COR HIGHLAND DR & ALTA	Y	4884

QUAD YEAR	ELEV FOOT/METER	DESCRIPTION	BM N	UMBER
LA CANADA (2005)		IN N CB 300MM(1FT) W/O BC MARKRIDGE RD 4.5M(15FT) 0.5M(165FT) E/O C/L PINE CONE RD	Y	4901
LA CANADA (2005)	2,069.593 L&T IN S CE 630.814 RAMSDELL	3 300MM(1FT) W/O BCR @ SW COR MARKRIDGE RD & AVE	Υ	4904
LA CANADA (2005)	2,030.278 RDBM TAG 618.831 COR MARK	IN W CB PENNSYLVANIA AVE 1M(3.3FT) S/O BCR @ SW (RIDGE RD	Υ	4906
LA CANADA (2005)	1,832.180 RDBM TAG 558.450 PENNSYLVA	IN S CB ORANGE AVE 600MM(2FT) W/O BCR @ SW COR ANIA AVE	Υ	4910
PASADENA (2005)		ON IN E CB ALTADENA DR NR N END C. B. 9.8M(32FT) E/O 30FT) N/O C/L PROD VERANADA AVE MKD (Z 172 RESET	Y	4942
PASADENA (2005)	1,042.848 RDBM TAG 317.861 PEPPER DR	IN E CB 7.3M(24FT) N/O BCR @ NE COR NEW YORK DR &	Υ	4949
PASADENA (2005)	1,073.434 RDBM TAG 327.184 NEW YORK	IN E CB MIDLOTHIAN DR 25M(82FT) N/O BCR @ NE COR DR	Υ	5058
PASADENA (2005)	1,134.286 RDBM TAG 345.731 NEW YORK	IN W CB ALLEN AVE 15.2M(50FT) N/O BCR @ NW COR DR	Υ	5060
PASADENA (2005)		WALK 600MM(2FT) N/O CF 7M(23FT) W/O BCR @ NW COR DR & ALLEN AVE MKD (ALTADENA K 3 RM RE 5869)	Y	5061
PASADENA (2005)	1,148.583 RDBM TAG 350.089 SIERRA BOI	IN E CB 10M(32.8FT) S/O BCR @ SE COR NEW YORK DR & NITA AVE	Y	5062
PASADENA (2005)	1,155.797 SPK IN S CE 352.288 HOLLISTON	3 1M(3.3FT) W/O BCR @ SW COR NEW YORK DR & I AVE	Υ	5065
PASADENA (2005)		IN TOP CONC RETAINING WALL 4M(13FT) E/O CF () S/O BCR @ SE COR NEW YORK DR & MAR VISTA AVE	Υ	5066
PASADENA (2005)	1,111.107 L&SPK IN N 338.666 MOLINO AV	CB NEW YORK DR 7M(23FT) E/O BCR @ NE COR EL 'E	Υ	5070
BASELINE (2005)	*	ND CONC WALK TO HSE #748 LOMA ALTA DR 9.5M(31FT) DM(65FT) E/O C/L LINCOLN AVE	Υ	5078
PASADENA (2005)		END OF WALK TO HSE #513 LOMA ALTA DR 9.5M(31FT) N/O 10FT) E/O C/L THURIN AVE	Υ	5080
PASADENA (2005)	1,415.119 L&BR IN S C 431.330	CB @ BCR @ SE COR LOMA ALTA DR & OLIVE AVE	Υ	5082
PASADENA (2005)	1,485.580 BT SPK IN N 452.806 LOMA ALTA	N CB 300MM(1FT) W/O BCR @ NW COR GLENROSE AVE & DR MKD (AE 421)	Υ	5083
PASADENA (2005)	1,487.347 RDBM TAG 453.345 LOMA ALTA	IN S CB 1M(3FT) E/O BCR @ SE COR GLENROSE AVE & DR	Υ	5084
PASADENA (2005)	1,553.914 SPK IN N CE 473.634 OAKS AVE	B 2.5M(8FT) W/O BCR @ NW COR LOMA ALTA DR & FAIR	Υ	5085

QUAD YEAR	ELE FOOT	DESCRIPTION /METER	BMN	IUMBER
PASADENA (2005)	1,552.297 473.142	L&T IN S CB 1M(4FT) E/O BCR @ SE COR FAIR OAKS AVE & WAPELLO ST	Y	5086
PASADENA (2005)	·	L&BN IN N CB 300MM(1FT) E/O BCR @ NE COR LOMA ALTA DR & CANON BL	Υ	5091
PASADENA (2005)		LACE TAG IN N CB LOMA ALTA DR 7.5M(24FT) E/O C/L PROD MORENGO AVE	Υ	5093
PASADENA (2005)		BT SPK IN S CB 600MM(2FT) E/O BCR @ SE COR LAKE AVE & MOUNT CURVE AVE $$ MKD (AE 725)	Υ	5097
PASADENA (2005)		BT SPK IN E CB 600MM(2FT) S/O BCR @ NE COR WAPELLO ST & LAKE AVE MKD (AE 597A)	ΞY	5098
PASADENA (2005)		RDBM TAG IN E CB 600MM(2FT) N/O BCR @ SE COR LAKE AVE & WAPELLO ST	Υ	5099
PASADENA (2005)	,	BT SPK IN E CB 1.5M(5FT) S/O BCR @ SE COR DOLORES DR & LAKE AVE MKD (AE 31)	Υ	5101
PASADENA (2005)		L&SPK IN CONC HDWL @ SE COR ALTADENA DR & HOLLISTON AVE 9M(30FT) S/O & 6.5 M(21FT) E/O C/L INT	Υ	5114
PASADENA (2005)		USC&GS MON ON TOP OF CONE SHAPED ROCK 18.5M(60FT) N/O C/L ALTADENA DR & 3.5M(11.5FT) W/O C/L PROD ROOSEVELT AVE 11.5M(38FT) NE/O PP #806193E N SIDE OF DIRT TURN OUT MKD (A-173 1934)	Y	5115
PASADENA (2005)		L&LADPW BM TAG 300MM(1FT) W/O BCR @ NW COR SIERRA MADRE BL & WASHINGTON BL	Υ	5533
LA CANADA (2005)		RDBM TAG IN E CB 300MM(1FT) S/O BCR @ SE COR BRIGGS AVE & HENRIETTA AVE	Υ	5653
LA CANADA (2005)		RDBM TAG IN E CB 300MM(1FT) N/O BCR @ NE COR BRIGGS AVE & PICKENS CYN RD	Υ	5655
LA CANADA (2005)		RDBM TAG IN W CB BRIGGS AVE 4M(12FT) S/O END OF CB 6.5 M(21FT W/O C/L & 46M(150FT) N/O C/L PROD PICKENS CYN RD) Y	5656
LA CANADA (2005)		RDBM TAG IN CONC SLAB @ EDGE OF RD 5.5M(19FT) E/O C/L BRIGG AVE & 13M(42.7FT) S/O C/L PROD OLIVE AVE	3 Y	5657
PASADENA (2005)		RD HD SPK IN S CB (SERV RD) 300MM(1FT) E/O BCR @ SE COR FAIR OAKS AVE & ALTADENA DR 18M(59FT) S/O & 18M(59FT) E/O C/L INT MKD (AE 256)	Y	6484
PASADENA (2005)	,	BT SPK IN N CB BRIDGE ABUT 3.5M(12FT) W/O BCR @ NW COR ALTADENA DR & CREST DR	Υ	6485
PASADENA (2005)		RD HD SPK IN S CB 300MM(1FT) W/O BCR @ SW COR ALTADENA DR TANOBLE DR MKD (BM NO 6)	& Y	6489
PASADENA (2005)		RDBM TAG IN W CB 300MM(1FT) N/O BCR @ NW COR ALTADENA DR TANOBLE DR	& Y	6490
PASADENA (2005)	,	CSBM MON IN WELL 450MM(1.5FT) N/O CF @ NW COR ALTADENA DR & CRESCENT DR (WLY) MKD (BM 24-30 1952)	Y	6491

QUAD YEAR	ELE FOOT/	DESCRIPTION METER	BMN	IUMBER
PASADENA (2005)		CSBM IN E END C. B. 1M(3.3FT) W/O BCR @ NE COR ALTADENA DR & CRESCENT DR E MKD (BM 24-31A 1963 RE 5869)	Y	6494
PASADENA (2005)		SQ HD SPK IN SLY CB ALTADENA DR 3M(9FT) E/O BCR @ SE COR ROOSEVELT AVE MKD (AE 68)	Y	6497
PASADENA (2005)		SPK IN N CB GLEN CYN RD @ BCR @ NW COR HARDING AVE MKD (AE 204) (E/O ALTADENA DR)	Y	6498
PASADENA (2005)	1,031.678 314.456	RDBM TAG IN E CB ALTADENA DR $6\text{M}(20\text{FT})$ N/O C/L PROD BERENDO ST	Υ	6500
PASADENA (2005)	1,371.583 418.060	L&T IN E CB @ N END C. B. @ NE COR ALTADENA DR & PINECREST DI	RΥ	6503
BASELINE (2005)		SPK IN S CB 1M(3.3FT) E/O BCR @ SE COR LINCOLN AVE & MENDOCINO ST	Y	6505
BASELINE (2005)		L&T IN CTR CONC DR TO HSE #3180 LINCOLN AVE $\&74M(243FT)$ S/O C/L PALM ST	Υ	6507
PASADENA (2005)		SPK IN S CB LOMA ALTA DR 1M(4FT) E/O C/L PROD CHANEY TRAIL MKD (AE 420)	Υ	6509
PASADENA (2005)		SPK IN E CB RET 300MM(1FT) N/O BCR @ SE COR LAKE AVE & ALTA PINE DR	Υ	6511
PASADENA (2005)		SPK IN N CB 1.5M(5FT) W/O BCR @ NW COR ALTADENA DR & GLENROSE AVE MKD (AE 253)	Υ	6519
PASADENA (2005)		CS MON IN N CB (S BBL) SIERRA MADRE BLVD 7.5M(24.6FT) E/O BCR 7.5M(24.6FT) N/O C/L & 27M(89FT) E/O C/L SIERRA MADRE VILLA MKD (BM 24-44A 1963)	Υ	6539
PASADENA (2005)		L&T IN W CB @ BCR @ NW COR SIERRA MADRE VILLA & ORANGE GROVE BLVD	Υ	6541
PASADENA (2005)		RAMSET IN S CB RET 5M(16.4FT) E/O BCR @ SW COR ORANGE GROVE BLVD & SIERRA MADRE VILLA AVE	Υ	6542
PASADENA (2005)		CS MON 1M(3.3FT) E/O CF 3M(9.8FT) N/O BCR @ NE COR PALOMA DR & ALTADENA DR MKD (SIERRA MADRE A-5A RM 4 1963)	Y	6550
LA CANADA (2005)	•	RDBM TAG IN N CB 1.5M(5FT) W/O BCR @ NW COR FOOTHILL BLVD & CASTLE RD	Υ	6558
LA CANADA (2005)		RDBM TAG @ E END CHANNEL HDWL 2M(6.5FT) N/O CF 58M(190FT) E/O & 14M(46FT) N/O C/L INT MONTROSE AVE & PENNSYLVANIA AVE	Υ	6561
LA CANADA (2005)	,	RDBM TAG IN S CB 300MM(1FT) W/O BCR @ SW COR BRIGGS AVE & FAIRMOUNT AVE	Υ	6577
LA CANADA (2005)	1,647.494 502.158	BT SPK IN N CB @ BCR @ NW COR BRIGGS AVE & FAIRMOUNT AVE	Υ	6578
LA CANADA (2005)		RDBM TAG IN N CB ROCKDELL ST 5.2M(17FT) N/O C/L & 10.4M(35FT) W/O C/L ROSEMONT AVE	Υ	6581

QUAD YEAR	ELE FOOT	DESCRIPTION E /METER	3 M N	IUMBER
LA CANADA (2005)	,	RDBM TAG IN S CB 300MM(1FT) W/O BCR @ SW COR ROCKDELL ST & ROSEMONT AVE	Y	6582
LA CANADA (2005)		RDBM TAG IN SE COR BRIDGE 1M(3.3FT) W/O E END 39M(128FT) E/O C/L PINECONE RD & 4M(13FT) S/O C/L MARKRIDGE RD	Υ	6585
LA CANADA (2005)		RDBM TAG IN S CB EL CAMINITO ST 300MM(1FT) E/O BCR @ SE COR PENNSYLVANIA AVE	Υ	6588
LA CANADA (2005)		L&SPK IN S CB ALTURA AVE 1.5M(5FT) W/O BCR @ SW COR PENNSYLVANIA AVE MKD (BM)	Υ	6592
LA CANADA (2005)		RDBM TAG IN S CB HIGHLAND DR 300MM(1FT) W/O C. B. 7.5M(24.6FT) S/O C/L HIGHLAND DR & 29M(95FT) E/O C/L CHEVY CHASE DR	Υ	6605
LA CANADA (2005)		RDBM TAG IN W CB CHEVY CHASE DR 1M(3.3FT) N/O C. B. 5.5M(18FT) W/O C/L & 30M(98FT) N/O C/L HIGHLAND DR	Υ	6606
LA CANADA (2005)		RDBM TAG IN E CB DURHAM PL 300MM(1FT) S/O CB END 3M(10FT) E/O C/L & 10.5M(34FT) S/O C/L CHEVY CHASE DR	Y	6607
LA CANADA (2005)	· ·	L&BN IN W CB WINDSOR PL 300MM(1FT) S/O BCR @ SW COR CHEVY CHASE DR MKD (BM)	Υ	6609
LA CANADA (2005)		L&BN IN S END C. B. 9M(29.5FT) W/O C/L CHEVY CHASE DR & 6M(20FT) N/O C/L FLINTRIDGE AVE	Υ	6611
LA CANADA (2005)	1,202.233 366.442	L&T IN E CB CHEVY CHASE DR ON OR NR C/L PROD DESCANSO DR	Y	6615
LA CANADA (2005)		L&BN IN W CB DESCANSO DR 300MM(1FT) N/O BCR @ NW COR PADRES TRAIL	Υ	6617
LA CANADA (2005)		L&FC TAG IN ELY CB DESCANSO DR 8.5M(28FT) E/O C/L & 19M(62FT) N/O C/L PADRES TRAIL	Υ	6618
LA CANADA (2005)		L&BR IN WLY CB DESCANSO DR 300MM(1FT) S/O BCR @ SW COR ENCINAS DR	Υ	6619
LA CANADA (2005)		RDBM TAG IN ELY CB DESCANSO DR 2M(6.5FT) N/O BCR @ NE COR ENCINAS DR	Y	6620
LA CANADA (2005)		BT SPK IN S CB DESCANSO DR 8.5M(28FT) S/O C/L & 1M(3.3FT) E/O C/L PROD FAIRLAWN DR	Υ	6621
LA CANADA (2005)		RDBM TAG IN N CB DESCANSO DR 300MM(1FT) W/O BCR 8.5M(28FT) N/O C/L & 16.5M(54FT) W/O C/L FAIRLAWN DR	Υ	6622
LA CANADA (2005)		RDBM TAG IN W CB 1M(3.3FT) S/O BCR @ SW COR DESCANSO DR & VERDUGO RD	Υ	6623
LA CANADA (2005)		L&T IN E CB 150MM(0.5FT) S/O BCR @ SE COR DESCANSO DR & VERDUGO RD	Υ	6624
BASELINE (2005)		RDBM TAG IN W CB 600MM(2FT) N/O BCR @ NW COR LINCOLN AVE & WOODBURY RD	Υ	7709
LA CANADA (2005)		RDBM TAG IN E CB 300MM(1FT) N/O BCR @ NE COR BRIGGS AVE & ORANGE COVE AVE	Y	7715

QUAD YEAR	ELE FOOT	DESCRIPTION B /METER	ΜN	UMBER
LA CANADA (2005)		RDBM TAG IN E CB 300MM(1FT) S/O BCR @ SE COR BRIGGS AVE & ORANGE COVE AVE	Υ	7716
LA CANADA (2005)		L&BN IN E CB 600MM(2FT) S/O C. B. @ NE COR VENTURA ST & STERLING PL MKD (BM)	Υ	7717
LA CANADA (2005)		SQ SPK IN W CB 1.5M(5FT) N/O END CB @ NW COR VENTURA ST & STERLING PL MKD (BM 51)	Υ	7718
PASADENA (2005)		RDBM TAG IN E CB 600MM(2FT) N/O BCR @ NE COR WOODBURY RD & FAIR OAKS AVE	Υ	7719
PASADENA (2005)		RDBM TAG IN W CB 450MM(1.5FT) N/O BCR @ NW COR WOODBURY RD & FAIR OAKS AVE	Υ	7720
PASADENA (2005)		SPK IN W CB 21M(69FT) N/O BCR @ NW COR WOODBURY RD & GLENROSE AVE MKD (AE 536)	Υ	7721
PASADENA (2005)		SPK IN N CB 300MM(1FT) E/O BCR @ NE COR ALTADENA DR & MARENGO AVE MKD (AE 269)	Υ	7723
PASADENA (2005)		FC TAG IN S CB 1M(3FT) W/O BCR @ SW COR ALTADENA DR & BERENDO ST	Υ	7725
PASADENA (2005)		RDBM TAG IN W CB 600MM(2FT) N/O BCR @ NW COR ALTADENA DR & NEW YORK DR	Υ	7726
PASADENA (2005)		RDBM TAG IN W CB 300MM(1FT) N/O BCR @ NW COR CASA GRANDE ST & ALTADENA DR	Υ	9462
PASADENA (2005)		RDBM TAG IN E CB RET 300MM(1FT) N/O BCR @ SE COR NEW YORK DR & LAKE AVE	Υ	9467
PASADENA (2005)	,	RDBM TAG IN E CB 300MM(1FT) S/O BCR @ NE COR NEW YORK DR & LAKE AVE	Y	9468
PASADENA (2005)		CSBM MON 300MM(1FT) N/O CF @ BCR @ NW COR SANTA ROSA AVE & WOODBURY RD MKD (BM 24-15A 1971)	Υ	9470
PASADENA (2005)		RDBM TAG IN N CB 1M(3.3FT) E/O BCR @ NW COR SANTA ANITA AVE & WOODBURY RD	Υ	9471
PASADENA (2005)		L&PK NAIL IN W CB 600MM(2FT) N/O BCR @ NW COR ALTADENA DR & PINECREST DR	Υ	9475
PASADENA (2005)	· · · · · · · · · · · · · · · · · · ·	RDBM TAG IN E CB 300MM(1FT) N/O BCR @ NE COR ALTADENA DR & PORTER AVE	Υ	9476
PASADENA (2005)		CSBM MON 5M(16FT) N/O BCR @ NW COR ALTADENA DR & LAKE AVE MKD (BM 24-25A)	Υ	9478
PASADENA (2005)		L&T IN W CB 300MM(1FT) N/O BCR @ NW COR ALTADENA DR & GARFIAS DR	Υ	9479
PASADENA (2005)	,	L&T IN S CB 900MM(3FT) W/O BCR @ SW COR NEW YORK DR & HARDING AVE	Υ	9480

QUAD YEAR	DESCRIPTION FOOT/METER	BM NUMBER
PASADENA (2005)	1,333.479 RDBM TAG IN W CB @ S END C. B. @ NW COR ALTADENA DR & 406.446 FAIROAKS AVE	Y 9483
PASADENA (2005)	1,122.994 CSBM MON IN N END C. B. 14M(46FT) N/O BCR @ NW COR 342.290 WOODBURY RD & FAIR OAKS AVE MKD (BM 24-16A 1971)	Y 9484
PASADENA (2005)	1,295.387 L&T NR CTR CB RET @ NE COR LAKE AVE & MARCHETA ST 394.835	Y 9485
PASADENA (2005)	1,295.523 L&T IN W CB RET 600MM(2FT) N/O BCR @ SW COR LAKE AVE & 394.877 MARIPOSA ST	Y 9486
PASADENA (2005)	1,249.976 CSBM MON @ BCR @ NE COR LAKE AVE & MENDOCINO ST MKI 380.994 24-26D 1975)	D (BM Y 9487
PASADENA (2005)	1,187.642 L&T IN E CB 1M(3.3FT) S/O BCR @ NE COR LAKE AVE & BOSTON 361.994	IST Y 9489
PASADENA (2005)	1,186.445 L&T IN W CB LAKE AVE 12M(39FT) N/O C/L PROD BOSTON ST 361.630	Y 9490
LA CANADA (2005)	1,085.922 RDBM TAG IN W END C. B. 14M(46FT) E/O BCR @ NE COR WOOD 330.990 RD & WINDSOR AVE	OBURY Y 9542
LA CANADA (2005)	1,084.449 RDBM TAG IN S CB 300MM(1FT) W/O BCR @ SW COR WOODBUF 330.541 & WINDSOR AVE	RY RD Y 9543
LA CANADA (2005)	1,237.523 RDBM TAG IN W CB 300MM(1FT) N/O BCR @ NW COR OAKWOOI 377.198 FOOTHILL BLVD	DST& Y 9547
LA CANADA (2005)	1,223.007 RDBM TAG IN W CB @ BCR @ NW COR CASITAS AVE & MARIPO 372.774	SA ST Y 9548
LA CANADA (2005)	1,529.256 RDBM TAG IN N CB 1.5M(5FT) W/O BCR @ NW COR FOOTHILL BI 466.119 BRIGGS AVE	LVD & Y 9952
LA CANADA (2005)	2,072.401 RDBM TAG IN SLY CB 1.5M(5FT) E/O BCR @ SE COR RAMSDELL 631.670 MARKRIDGE RD	AVE & Y 9953
LA CANADA (2005)	1,757.118 L&BN IN E CB BRIGGS AVE @ 16M(52.5FT) S/O C/L PROD LOS AM 535.571 ST	//IGOS Y 9958
LA CANADA (2005)	2,038.267 RDBM TAG IN SLY CB MTN PINE DR 600MM(2FT) W/O BCR @ SW 621.266 PINEGLEN RD	/COR Y 9959
LA CANADA (2005)	2,040.699 RDBM TAG IN NLY CB MTN PINE DR 600MM(2FT) W/O BCR @ NW 622.007 PINEGLEN RD	V COR Y 9960
LA CANADA (2005)	1,475.469 RDBM TAG IN W CB PENNSYLVANIA AVE 300MM(1FT) N/O BCR @ 449.724 COR ALTURA AVE	D) NVV Y 9961
LA CANADA (2005)	1,392.884 L&SPK IN SLY CB MONTROSE AVE 1.5M(5FT) E/O BCR @ SE COF 424.552 PENNSYLVANIA AVE	R Y 9962
LA CANADA (2005)	1,386.594 RDBM TAG IN NLY CB MONTROSE AVE 1M(3.3FT) W/O BCR @ NV 422.635 RAMSDELL AVE	W COR Y 9963
LA CANADA (2005)	1,383.959 SPK&L IN SLY CB MONTROSE AVE 3M(9.8FT) W/O BCR @ SW CC 421.832 RAMSDELL AVE MKD (BM)	OR Y 9964

QUAD YEAR	ELE FOOT/	V DESCRIPTION METER	BM N	UMBER
LA CANADA (2005)		SPK&L IN SLY CB MONTROSE AVE 4M(13FT) W/O BCR @ SW COR LA CRESCENTA AVE	Υ	9965
LA CANADA (2005)		RDBM TAG IN ELY CB LA CRESCENTA AVE $600\mathrm{MM}(2\mathrm{FT})$ S/O BCR @ SECOR MONTROSE AVE	Y	9966
LA CANADA (2005)	1,346.184 410.318	RDBM TAG IN SLY CB MONTROSE AVE 4.5M(14.8FT) W/O BCR @ SW COR	Υ	9967
LA CANADA (2005)		RDBM TAG IN SLY CB MONTROSE AVE 600MM(2FT) W/O BCR @ SW COR OCEAN VIEW BLVD	Υ	9968
LA CANADA (2005)		RDBM TAG IN ELY CB OCEAN VIEW BLVD CB 600MM(2FT) N/O BCR @ NE COR MONTROSE AVE	Υ	9969
LA CANADA (2005)		RDBM TAG IN E CB OCEAN VIEW BLVD 1.5M(5FT) S/O BCR @ SE COR LUANA LN	Y	9970
LA CANADA (2005)		RDBM TAG IN E CB 1M(3.3FT) N/O BCR @ NE COR OCEAN VIEW BLVD & LUANA LN	Υ	9971
LA CANADA (2005)		RDBM TAG IN E CB 600MM(2FT) N/O BCR @ NE COR ORANGE AVE & RAMSDELL AVE	Υ	9972
PASADENA (2005)		DPW BM TAG IN E CB 300MM(1FT) S/O BCR @ SE COR ALTADENA DR & PALOMA DR	Υ	10291
PASADENA (2005)		CITY ENGR RCE TAG #5909 IN W CB 300MM(1FT) S/O BCR @ SW COR ALTADENA DR & CASA GRANDE ST	Υ	10292
PASADENA (2005)		L&BR IN E CB RET 3M(10FT) N/O BCR @ SE COR ALTADENA DR & WASHINGTON BLVD	Υ	10293
PASADENA (2005)	942.327 287.222	L&SPK IN E CB ALTADENA DR & 3.7M(12FT) S/O C/L PROD GARFIAS DI W	₹Y	10294
PASADENA (2005)	984.196 299.984	L&BR IN E CB RET 1M(3.3FT) S/O BCR @ NE COR ALTADENA DR & NEW YORK DR	Y	10295
LA CANADA (2005)		DPW BM TAG IN S CB 600MM(2FT) E/O BCR @ SE COR WOODBURY R & 210 FRWY OVERPASS BRIDGE #52-2198 (644M(0.4MI) W/O C/L WINDSOR AVE)	ЭΥ	10298
LA CANADA (2005)		DPW BM TAG IN S CB 600MM(2FT) W/O BCR @ SW COR WOODBURY RD & 210 FRWY OVERPASS BRIDGE #52-2198 (644M(0.4MI) W/O C/L WINDSOR AVE)	Y	10299
LA CANADA (2005)		CS MON IN W CB @ S END C. B. 12.5M(41FT) S/O BCR @ SW COR OAK GROVE DR & BERKSHIRE PL MKD (A7 2E RE 22726)	Υ .	10300
LA CANADA (2005)		DIVISION OF HWYS TAG IN CB RET 4.5M(15FT) S/O BCR @ NW COR OAK GROVE DR & BERKSHIRE PL	Υ	10301
LA CANADA (2005)		L&T IN CTR CB RET 8M(26FT) S/O BCR @ NW COR FOOTHILL BLVD & HAMPTON RD	Υ	10302

QUAD YEAR	ELE\ FOOT/I	1	BM N	UMBER
LA CANADA (2005)		DPW BM TAG IN E CB 1M(3.3FT) N/O BCR @ NE COR FOOTHILL BLVD 8 GOULD AVE @ C. B.	ķΥ	10303
LA CANADA (2005)		CS MON IN CONC GUTTER NR CTR OF CB RET @ NE COR FOOTHILL BLVD & ANGELES CREST HWY MKD (MTL A 12 RM 1 RE 5869)	Υ	10304
LA CANADA (2005)		CS MON FL 300MM(1FT) N/O CF 6M(20FT) W/O BCR @ NW COR FOOTHILL BLVD & ANGELES CREST HWY MKD (BM 47-7A 1966 RE 5869)	Y	10305
LA CANADA (2005)		CS MON IN S END HDWL 5M(16.4FT) W/O BCR @ NE COR FOOTHILL BLVD & LA CANADA BLVD MKD (BM 47-8A 1971 RE 5869)	Υ	10306
LA CANADA (2005)		LACO BM TAG IN S CB FOOTHILL BLVD 12M(39FT) S/O C/L ON C/L PROD LITTLETON PL	Υ	10309
LA CANADA (2005)		L&BR IN N CB 6M(19.7FT) E/O BCR @ NE COR FOOTHILL BLVD & RAMSDELL AVE	Υ	10310
LA CANADA (2005)		L&SPK IN E END C. B. 11M(36FT) W/O BCR @ NW COR FOOTHILL BLVE & PENNSYLVANIA AVE) Y	10311
PASADENA (2005)		DPW BM TAG IN S CB 300MM(1FT) W/O BCR @ SW COR SIERRA MADRE BLVD (S BBL) & SIERRA MADRE VILLA	Y	10350
PASADENA (2005)	1,337.067 407.539	L&BN IN MCR @ NW COR ALTADENA DR & CRESCENT DR (WLY)	Y	10351
PASADENA (2005)		CSBM MON IN S CB OF BRIDGE ABUT 7M(23FT) S/O C/L ALTADENA DR & 17M(55FT) W/O C/L PROD CREST DR MKD (BM 24-28C 1977 RE 22726		10352
PASADENA (2005)		BT SPK IN N CB 3M(10FT) E/O BCR @ NE COR MOUNT CURVE AVE & LAKE AVE MKD (A-15)	Y	10353
PASADENA (2005)	1,244.766 379.406	L&T IN E CB 1M(3.3FT) S/O BCR @ SE COR LAKE AVE & MENDOCINO ST E	Y	10354
PASADENA (2005)		DPW BM TAG IN N CB 300MM(1FT) E/O BCR @ NE COR SIERRA MADRIBLVD & WASHINGTON BLVD	ΞY	10355
PASADENA (2005)		DPW BM TAG IN W CB 1M(3.3FT) N/O BCR @ NW COR SIERRA MADRE BLVD & PALOMA ST	Υ	11200
PASADENA (2005)		DPW BM TAG IN ROCKWALL @ SW COR ALTADENA DR & KENGARY LN (PVT) 10M(33FT) W/O & 9M(30FT) S/O C/L INT	Y	11201
PASADENA (2005)		DPW BM TAG N CB 600MM(2FT) E/O END @ NW COR ALTADENA DR & CRESCENT DR E	Υ	11202
PASADENA (2005)		L&BR IN W CB RET 300MM(1FT) S/O BCR @ NW COR ALTADENA DR & MAIDEN LN	Υ	11203
PASADENA (2005)		L&T IN S CB 300MM(1FT) W/O BCR @ SW COR ALTADENA DR & SANTAROSA AVE	·Υ	11205
PASADENA (2005)		CSBM MON IN E CB @ S END C. B. 7M(23FT) N/O BCR @ NE COR ALTADENA DR & MARENGO AVE MKD (BM 24-23D 1977)	Y	11206

QUAD YEAR	ELE FOOT	V DESCRIPTION METER	BM N	UMBER
PASADENA (2005)		LACO DPW TAG IN W CB 2M(6.5FT) S/O BCR @ SW COR ALTADENA D & OLIVE AVE	RY	11207
PASADENA (2005)		FC MON IN WALK 1.5M(5FT) E/O BCR @ NE COR NEW YORK DR & PEPPER DR MKD (BM 60-75)	Υ	11208
PASADENA (2005)		DPW BM TAG IN W CB 1M(3.3FT) N/O BCR @ NW COR WOODBURY RE & EL MOLINO AVE (N)) Y	11209
PASADENA (2005)		DPW BM TAG IN N CB 1M(3.3FT) W/O BCR @ NW COR WOODBURY RE & MARENGO AVE) Y	11210
PASADENA (2005)		LACE TAG IN E CB 300MM(1FT) S/O BCR @ SE COR LOMA ALTA DR $\&$ ALTA PINE DR	Υ	11213
PASADENA (2005)		DPW BM TAG IN S CB LOMA ALTA DR $22M(72FT)$ W/O C/L DRWY TO HSE #160 (OPP SE COR FC R/W)	Υ	11214
PASADENA (2005)		SPK IN S CB @ E END C. B. 3M(10FT) E/O BCR @ SE COR LAKE AVE & ALTA PINE DR	Υ	11215
BASELINE (2005)	1,297.930 395.610	L&BR IN E CB 1M(3.3FT) N/O BCR @ NE COR LINCOLN AVE & PALM ST	Υ	11216
PASADENA (2005)		LS TAG #2959 IN E CB @ BCR @ SE COR SIERRA MADRE VILLA AVE & ELECTRIC DR	Υ	11217
PASADENA (2005)		PK NAIL IN N CB @ NE COR BRIDGE ABUT OVER EATON CYN WASH 12M(40FT) NLY C/L NEW YORK DR & 322M(0.2MI) ELY C/L ALTADENA DR	Y	11223
PASADENA (2005)		PK NAIL IN N CB @ NW COR BRIDGE ABUT OVER EATON CYN WASH 12M(40FT) NLY C/L NEW YORK DR & 276M(900FT) ELY OF C/L ALTADENA DR	Y	11224
LA CANADA (2005)		CS BR CAP IN WALK 7M(23FT) E/O BCR IN RET @ NW COR FOOTHILL BLVD & DALERIDGE DR	Υ	11226
LA CANADA (2005)		L&T IN S CB FOOTHILL BLVD 7.5M(25FT) S/O C/L & 18M(59FT) W/O C/L PROD DALERIDGE DR	Υ	11227
LA CANADA (2005)		DPW BM TAG IN W CB 1M(3.3FT) S/O BCR @ SW COR FOOTHILL BLVE & GEORGIAN RD	Y	11228
LA CANADA (2005)		DPW BM TAG IN S CB RET 2M(6.5FT) W/O BCR @ SE COR OCEAN VIEW BLVD & FOOTHILL BL	Υ	11230
LA CANADA (2005)	· ·	L&T IN N CB 16M(52.5FT) E/O BCR @ NE COR FOOTHILL BLVD & OCEAN VIEW BLVD	Υ	11231
LA CANADA (2005)		L&T IN SLY CB @ END OF CONC 11M(36FT) S/O C/L MONTROSE AVE 8 21M(69FT) E/O C/L ROSEMONT AVE	. Y	11232
LA CANADA (2005)		DPW BM TAG IN W CB 1M(3.3FT) S/O BCR @ SW COR LOS OLIVOS LN & PENNSYLVANIA AVE	ΙY	11233
LA CANADA (2005)		DPW BM TAG IN E CB 7M(23FT) N/O BCR (IN C.B.) @ NE COR LOS OLIVOS LN & PENNSYLVANIA AVE	Y	11234

QUAD YEAR	ELEV FOOT/MET		BM N	UMBER
LA CANADA (2005)	1,758.651 CO 536.038 ST	ENG TAG IN W CB PENNSYLVANIA AVE ON C/L PROD EL CAMINTO) Y	11235
LA CANADA (2005)		BR IN S CB RET 2M(6.5FT) E/O BCR @ SW COR PENNSYLVANNIA E & FRANCES AVE	Υ	11236
LA CANADA (2005)		SPK IN N CB 3M W/O BCR @ NW COR PENNSYLVANIA AVE & ANCES AVE 27M W & 4.5M N/O C/L INT	Y	11237
LA CANADA (2005)		BR IN E CB PENNSYLVANIA AVE 6.5M(21FT) E/O C/L & 11M(36FT) N/C . PROD RIMHILL RD	Y	11238
LA CANADA (2005)		BM MON IN W CB PENNSYLVANIA AVE 6.5M(21FT) W/O C/L & M(42.7FT) S/O C/L PROD MARKRIDGE RD MKD (BM 40-271 1966)	Y	11239
LA CANADA (2005)		W BM TAG IN N CB 1M(3.3FT) W/O BCR @ NW COR PENNSYLVANIA E & ORANGE AVE	Y	11240
LA CANADA (2005)		K&W IN SLY CB ORANGE AVE 21M(69FT) E/O BCR @ SE COR MSDELL AVE MKD (137)	Y	11241
LA CANADA (2005)		BR IN W CB RET 1.5M(5FT) N/O BCR @ SW COR ORANGE AVE & SEMONT AVE	Υ	11242
LA CANADA (2005)		BR IN S CB 175MM(0.6FT) E/O BCR @ SE COR ORANGE AVE & SEMONT AVE	Υ	11243
LA CANADA (2005)	1,890.057 CO 576.091 WH	ENG TAG IN E CB BRIGGS AVE 6M(19.7FT) N/O C/L PROD HITTIER DR	Y	11244
LA CANADA (2005)	1,198.497 L&F 365.303	FC TAG IN W CB @ BCR SW COR CASITAS AVE & HARRIET ST	Υ	11245
LA CANADA (2005)	410.261 MO	DISK IN E END CONC HDWL 5M(16.4FT) S/O CF 11M(36FT) S/O C/L NTROSE AVE & 36M(118FT) W/O C/L ROSEMONT AVE MKD (BM 0-30420 1967)	Y	11246
LA CANADA (2005)		CITY BR DISK IN SE COR C. B. 1M(3.3FT) W/O BCR @ NE COR EAN VIEW BLVD & LUANA LN MKD (PBM 09-00477 1987)	Υ	11247
LA CANADA (2005)		DPW TAG IN W CB 300MM(1FT) S/O BCR @ SW COR WINDSOR AVE A CANADA VERDUGO RD	Y	11248
LA CANADA (2005)		BR IN W CB 7M(23FT) N/O BCR @ NW COR WINDSOR AVE & LA NADA VERDUGO RD	Y	11249
LA CANADA (2005)	1,142.348 L&B 348.189 PRO	BR IN E CB WINDSOR AVE 14.5M(48FT) E/O C/L & @ OR NR C/L OD KENT ST	Y	11250
LA CANADA (2005)	·	CO DPW TAG IN N CB 400MM(1.3FT) W/O BCR @ NW COR KENT ST VINDSOR AVE	Υ	11251
LA CANADA (2005)		BR IN S CB HIGHLAND DR 8M(26FT) S/O C/L ON C/L PROD (210) WY OVERPASS	Y	11252
LA CANADA (2005)		W BM TAG IN S CB BERKSHIRE AVE 1M(3.3FT) E/O BCR @ SE COR EVY CHASE DR	Υ	11254

QUAD YEAR	ELE FOOT	V DESCRIPTION METER	BM N	UMBER
LA CANADA (2005)		DPW BM TAG IN W CB CHEVY CHASE DR 4M(13FT) N/O C/L PROD BERKSHIRE AVE	Y	11255
LA CANADA (2005)		L&BR IN W CB CHEVY CHASE DR @ S END C. B. 5M(16FT) W/O C/L & 26M(85.3FT) N/O C/L DESCANSO DR (TO THE W)	Y	11256
LA CANADA (2005)		CS MON IN CONC PAD 7M(23FT) N/O C/L HIGHLAND DR & 360M(0.2MI) W/O BERKSHIRE AVE E 4.5M(14.8FT) W/O PP #2288439E 1M(3.3FT) N/O GUARD RAIL MKD (TRAV STA ALTADENA B-2 1966)		11257
PASADENA (2005)		LACO BM TAG IN N CB SIERRA MADRE BLVD (S BRL) 300MM(1FT) E/O BCR 322M(0.2MI) E/O EATON CYN RD (OPP HSE #3150)	Y	11549
PASADENA (2005)		L&T IN N CB NEW YORK DR 322M(0.2MI) W/O SIERRA MADRE BLVD (6.5FT W/O C/L DRWY TO HSE #3271)	Y	11550
PASADENA (2005)		L&LS TAG #3222 IN N CB NEW YORK DR @ C/L PROD BRADLEY ST	Y	11551
PASADENA (2005)		FC MON IN WELL DN 200MM(0.7FT) ON C/L MEDIAN NEW YORK DR 9.5M(31FT) W/O NOSE @ ENT TO EATON FLOOD CONTROL YD 370M(0.2MI) NW/O BRADLEY ST MKD (BM 060-02466 1968)	Υ	11552
PASADENA (2005)		L&T IN S CB NEW YORK DR 12.5M(41FT) S/O C/L & 10M(32.8FT) ELY/O C/L EATON CYN RD	Y	11553
PASADENA (2005)	882.955 269.125	L&RCE TAG IN W CB 2M(6.5FT) S/O BCR @ SW COR ALTADENA DR & BRIGDEN RD	Y	11554
PASADENA (2005)		LACO BM TAG IN N CB 12M(39FT) E/O BCR @ NE COR ALTADENA DR LAKE AVE	& Y	11555
PASADENA (2005)	1,334.962 406.898	LACO BM TAG IN MCR @ SE COR ALTADENA DR & HIGHVIEW AVE	Y	11556
PASADENA (2005)	· ·	LACO BM TAG IN N CB 9.5M(31FT) E/O BCR @ NE COR ALTADENA DR & OLIVE AVE (@ E END C. B.)	Y	11557
PASADENA (2005)		USC&GS BM MON IN CONC POST FL NR MCR @ SE COR ALTADENA DR & DEORDOR CIRCLE MKD (W 172 RESET 1941)	Y	11558
PASADENA (2005)		L&T IN HDWL OVER CHANNEL 2.5M(8.2FT) W/O BCR @ NW COR NEW YORK DR & HARDING AVE (N)	Y	11559
PASADENA (2005)		SPK IN S CB 600MM(2FT) E/O BCR @ SE COR NEW YORK DR & SINALOA AVE	Y	11560
PASADENA (2005)		L&T IN W CB 1M(3.3FT) S/O BCR @ SW COR WOODBURY RD & MARENGO AVE	Y	11562
PASADENA (2005)		LACO BM TAG IN S CB 1.5M(5FT) E/O BCR @ SE COR WOODBURY RD & GLENROSE AVE	Y	11563
PASADENA (2005)		LACO BM TAG IN E CB 4.5M(14.8FT) S/O BCR @ SE COR LOMA ALTA DR & LALE AVE	Y	11564
PASADENA (2005)		CE TAG IN S CB 1.5M(5FT) W/O BCR @ SE COR MARENGO AVE & LOMA ALTA DR	Y	11565

QUAD YEAR	ELEV DESCRIPTION B FOOT/METER	ΜN	UMBER
LA CANADA (2005)	1,085.581 LACO BM TAG IN N CB @ BCR @ NW COR WOODBURY RD & CASITAS 330.886 AVE (@ E END C. B.)	Y	11566
LA CANADA (2005)	1,175.988 LACO BM TAG IN E CB @ S END C. B. @ NE COR VENTURA ST & 358.442 CASITAS AVE	Υ	11567
LA CANADA (2005)	1,200.431 L&T IN NW CB RET 4M(13FT) S/O BCR @ NW COR CASITAS AVE & 365.892 HARRIET ST	Υ	11568
LA CANADA (2005)	1,271.618 SM SQ HD SPK IN N CB 3M(9.8FT) W/O BCR @ NW COR HIGHLAND DR 387.590 & ALTA VISTA DR	Υ	11569
LA CANADA (2005)	1,259.284 LACO BM TAG IN NW COR CONC DRWY TO HSE #4033 CHEVY CHASE 383.831 DR 5.6M(18FT) S/O C/L & 250M(0.2MI) E/O FLINTRIDGE AVE N 1M(3.3FT) E/O E SIDE STONE PILLAR MAIL BOX	Y	11570
LA CANADA (2005)	1,452.817 CS MON IN WK 500MM(1.6FT) N/O CF 13.5M(44FT) N/O C/L FOOTHILL 442.820 BLVD & 9M(29.5FT) E/O C/L PROD ALTA CANYNADA RD MKD (CRES K-11 RM-1 1966)	Υ	11571
LA CANADA (2005)	1,104.310 SPK IN S CB 500MM(1.6FT) W/O END CB @ SE COR OAK GROVE DR & 336.595 FOOTHILL BLVD (ENT TO WATERSHED PARK)	Y	11572
LA CANADA (2005)	1,277.148 RAMSET&W IN E CB 1M(3.3FT) N/O BCR @ SE COR FOOTHILL 389.276 BLVD & BEULAH DR	Υ	11573
LA CANADA (2005)	1,422.595 SPK IN S CB FOOTHILL BLVD 12M(39FT) S/O C/L & 2M(6.5FT) W/O C/L 433.608 PROD LOMA VISTA DR	Υ	11574
LA CANADA (2005)	1,565.683 LACO BM TAG IN S CB FOOTHILL BLVD 1M(3.3FT) E/O BCR @ SE COR 477.222 LA CRESENTA AVE	Υ	11575
LA CANADA (2005)	1,925.559 LACO BM TAG IN W CB 1M(3.3FT) S/O BCR @ SW COR BRIGGS AVE & 586.912 CINCO CASITA LN (PVT)	Υ	11577
LA CANADA (2005)	1,774.081 L&T IN S CB ORANGE AVE & 5.5M(18FT) W/O C/L PROD EL ADOBE LN 540.742	Υ	11578
PASADENA (2005)	912.002 L&DPW TAG IN S CB 300MM(1FT) W/O BCR @ SW COR ALTADENA DR 277.979 & WASHINGTON BL	Υ	11809
PASADENA (2005)	1,071.847 L&T @ MOC OF SE COR COOLIDGE AV & HARDING AV (W/O 326.700 ALTADENA DR)	Υ	11810
PASADENA (2005)	1,387.622 L&DPW TAG @ MOC OF NW COR PORTER AV & ATADENA DR 422.948	Υ	11811
PASADENA (2005)	1,380.340 L&T IN CONC HDWL @ SW COR ALTADENA DR & HOLLISTON AV 420.729	Y	11812
PASADENA (2005)	1,149.848 PK NAIL IN W CB @ ECR @ SW COR NEW YORK DR & SIERRA BONITA 350.475 AV	Υ	11814
PASADENA (2005)	1,153.792 L&BM TAG IN W CB 300MM(1FT) N/O ECR @ SW COR NEW YORK DR & 351.677 MAR VISTA AV	Υ	11815
PASADENA (2005)	915.031 L&BM TAG IN N CB 5.2M(17FT) W/O BCR @ NE COR NEW YORK DR & 278.902 EATON CYN DR	Υ	11816

PAGE 18

QUAD	ELE ^v	DESCRIPTION B	MΝ	UMBER
YEAR	FOOT/	METER		
PASADENA (2005)		L&T IN N CB LOMA ALTA DR 9.1M(30FT) W/O C/L PROD LOMA ALTA DR & OLIVE AV	Y	11817
PASADENA (2005)	1,308.718 398.898	LA CO DPW TAG NEAR MOC @ NE COR LOMA ALTA DR & LINCOLN AV	Υ	11818
PASADENA (2005)		L&DPW TAG IN N CB 300MM(1FT) E/O BCR @ NE COR LINCOLN AV & ALTADENA DR	Υ	11819
PASADENA (2005)	1,223.218 372.838	L&DPW TAG @ MOC OF WCR @ SW COR LINCOLN AV & MENDOCINO ST	Y	11820
PASADENA (2005)		L&DPW TAG IN W CB IN CTR C.B. 18.3M(60FT) N/O BCR @ NW COT LINCOLN AV & FIGUEROA DR	Υ	11821
PASADENA (2005)	1,089.245 332.003	L&T IN MOC @ NW COR WOODBURY RD & LINCOLN AV	Υ	11822
PASADENA (2005)		L&T IN S CB 300MM(1FT) E/O BCR @ SW COR WOODBURY RD & SANTA ROSA AV	Υ	11823
PASADENA (2005)	· ·	SPK IN S CB 3.7M(12FT) E/O ECR @ SE COR WOODBURY RD & MADISON AV	Υ	11824
PASADENA (2005)		USGS BRASS DISK @ SLY CONC PILLER OF STEPS (ENTRANCE) TO ELIOT MIDDLE SCHOOL (BLDG #2184 LAKE AV)	Υ	11825
PASADENA (2005)		L&DPW TAG IN S CB 300MM(1FT) W/O BCR @ SW COR ALTADENA DR & GLENROSE AV	Υ	11826
LA CANADA (2005)		L&DPW TAG IN E CB 300MM(1FT) N/O ECR @ NE COR WOODBURY RD & CASITAS AV	Υ	11827
LA CANADA (2005)	,	L&DPW TAG IN N CB 300MM(1FT) W/O ECR @ NW COR CASITAS AV & MARIPOSA ST	Υ	11828
LA CANADA (2005)	1,365.914 416.332	L&LS#5301 TAG @ NE COR LA CANADA BL & FOOTHILL BL IN THE MOC	Υ	11829
LA CANADA (2005)	,	L&DPW TAG @ NE COR CONC PAD TO PAC BELL PANEL BOX 38.1M(125FT) N/O & 7.6M(25FT) W/O C/L INT CHEVY CHASE DR & FLINTRIDGE AV -/+ 5FT NWLY OF PP#620233H	Y	11830
LA CANADA (2005)	1,347.161 410.616	L&DPW TAG IN CB NEAR MOC @ SE COR MONTROSE AV & RAYMOND AV	Υ	11831
LA CANADA (2005)		L&LA CO ENG TAG IN CB NEAR MOC @ NE COR MONTROSE AV & BRIGGS AV	Y	11832
LA CANADA (2005)		L&DPW TAG IN W CB 450MM(1.5FT) S/O C.B. @ NW COR BRIGGS AV & LOS AMIGOS AV	Υ	11833